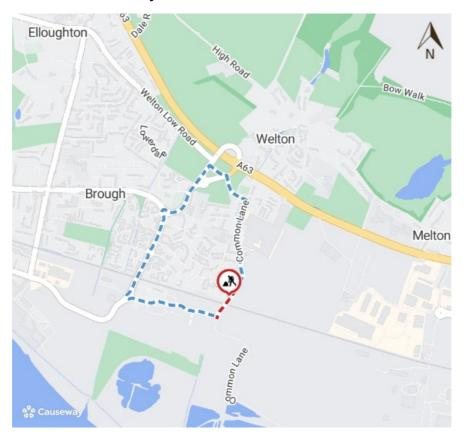
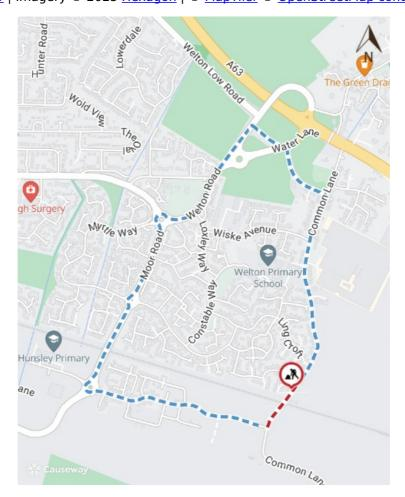


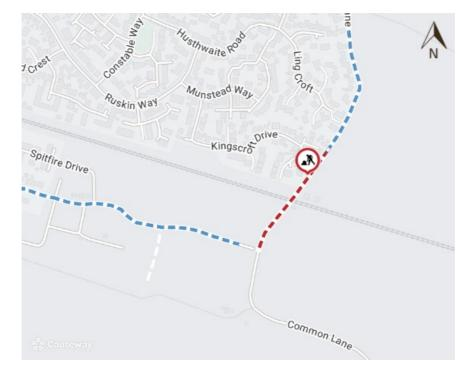
## PROPOSED PLAN OF WORKS AND ASSOCIATED DIVERSION

Site: Welton, Common Lane & Common Lane South Plan Number: 142600080



Imagery © 2025 MapTiler | Imagery © 2025 Hexagon | © MapTiler © OpenStreetMap contributors





 $Imagery @ 2025 ~\underline{MapTiler} \mid Imagery @ 2025 ~\underline{Hexagon} \mid @ ~\underline{MapTiler} @ ~\underline{OpenStreetMap\ contributors}$ 



Imagery © 2025 MapTiler | Imagery © 2025 Hexagon | © MapTiler © OpenStreetMap contributors